


Plaza 36

3615 - 3631 N MacArthur Blvd, Oklahoma City, OK 73122



OFFERING SUMMARY

Lease Rate: \$11.00 SF/yr (NNN)

Building Size: 13,440 SF

Available SF: 900 - 2,600 SF

Lot Size: 1.033 Acres

Year Built: 1970

Submarket: northwest

PROPERTY OVERVIEW

Well located strip center on the southwest corner of NW 36th & N MacArthur Blvd.

Tenants include: Electra Wireless, Angel Nails, Papa John's Pizza, Liberty Tax and La Taqueria de Lagos.

Surrounding Tenants: Buy For Less, Dollar General, Jersey Mikes, McDonalds, CVS,

Walgreens, Family Dollar, Boost Mobile.

The property is in close proximity to Southern Nazarene University, which has

approximately 2,165 students.


09232020

SPACES	LEASE RATE	SPACE SIZE	
3617 N MacArthur Blvd	\$11.00 SF/yr	2,600 SF	
3625 N MacArthur Blvd	\$11.00 SF/yr	1,500 SF	
3631A N MacArthur Blvd	\$11.00 SF/yr	900 SF	



Plaza 36

3615 - 3631 N MacArthur Blvd, Oklahoma City, OK 73122



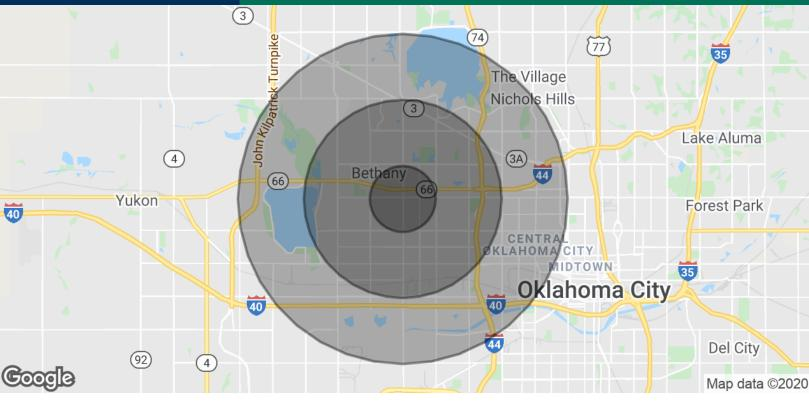


EV ERNST 405.843.7474 eernst@priceedwards.com priceedwards.com



Plaza 36

3615 - 3631 N MacArthur Blvd, Oklahoma City, OK 73122



POPULATION	1 MILE	3 MILES	5 MILES
Total Population	14,367	102,119	191,749
Average age	33.0	34.8	36.0
Average age (Male)	33.3	34.7	35.1
Average age (Female)	35.1	35.6	37.2

HOUSEHOLDS & INCOME	1 MILE	3 MILES	5 MILES
Total households	5,350	41,576	80,419
# of persons per HH	2.7	2.5	2.4
Average HH income	\$47,746	\$48,549	\$53,156
Average house value	\$108,828	\$115,863	\$131,843

^{*} Demographic data derived from 2010 US Census

TRAFFIC COUNTS

N MacArthur Blvd	north	19,574
N MacArthur Blvd	south	19,905
NW 36th	east west	12,677



EV ERNST 405.843.7474 eernst@priceedwards.com priceedwards.com