


# **DUNCAN TOWN SQUARE**

1803 N HIGHWAY 81, DUNCAN, OK 73533



#### PROPERTY DESCRIPTION

Duncan Town Square is located adjacent to the Wal-Mart Super Center on the highly traveled main retail corridor - US Highway 81 in Duncan, Oklahoma. This well manicured Center is home to national and regional tenants.

The Main Center is 100% occupied.

Two spaces located in the outparcel are available with frontage facing Elk Ave with easy access and excellent cotenancy.

## **TRAFFIC COUNTS**

U.S. Highway 81	north/south	24,200 VPD
-----------------	-------------	------------

#### OFFERING SUMMARY

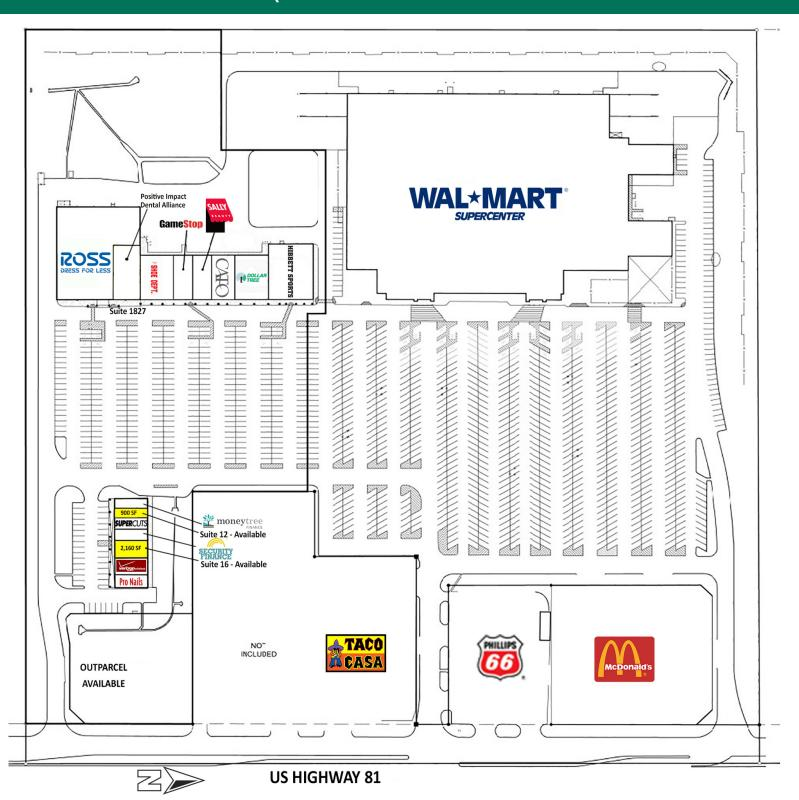
Lease Rate	<b>e Rate</b> Negotiab	
Number of Uni	ts:	15
Available SF:		900 - 2,160 SF
Building Size:		61,329 SF
SPACE	LEASE RATE	SPACE SIZE
Suite 12	Negotiable	900 SF
Suite 16	Negotiable	2,160 SF

#### **BRANDY RUNDEL**



# DUNCAN TOWN SQUARE

1803 N HIGHWAY 81, DUNCAN, OK 73533

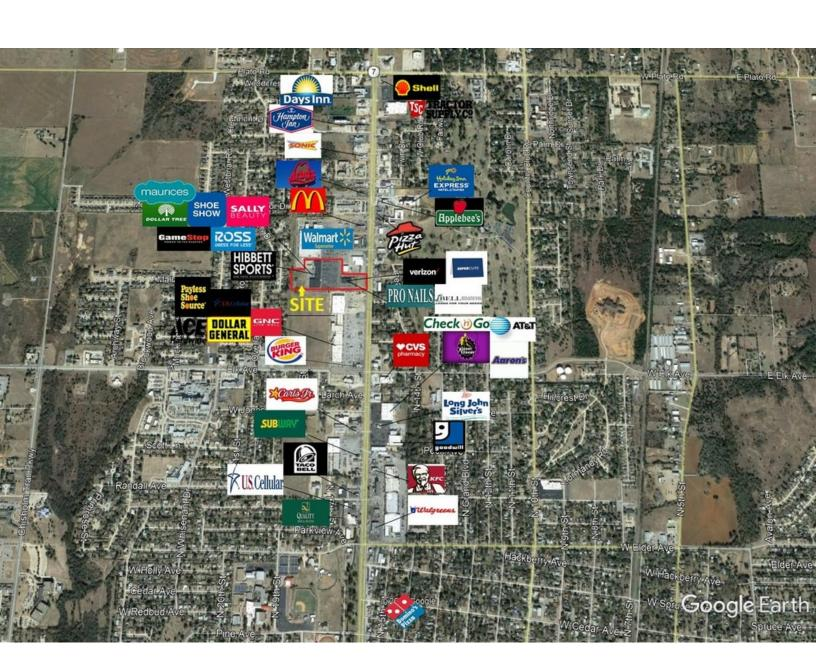


## **BRANDY RUNDEL**



DUNCAN TOWN SQUARE

1803 N HIGHWAY 81, DUNCAN, OK 73533



## **BRANDY RUNDEL**



## **DUNCAN TOWN SQUARE** 1803 N HIGHWAY 81, DUNCAN, OK 73533 Marlow Bray (29) Central High Lawton Pumpkin Center (65) Tuss Duncan eronimo Velma Countyline (81) **Empire City** Alma Santa Fe Comanche Map data ©2024 Google

POPULATION	1 MILE	5 MILES	10 MILES
Total Population	3,100	28,571	37,327
Average Age	44.8	39.4	39.6
Average Age (Male)	41.7	37.2	37.4
Average Age (Female)	47.7	41.6	41.5
HOUSEHOLDS & INCOME	1 MILE	5 MILES	10 MILES
Total Households	1,325	11 770	14.044
	1,323	11,770	14,944
# of Persons per HH	2.3	2.4	2.5
# of Persons per HH Average HH Income	·	<u> </u>	<u> </u>
·	2.3	2.4	2.5

2020 American Community Survey (ACS)

07262024

## **BRANDY RUNDEL**